


PRESERVING **HISTORICAL** LANDSCAPE FOR THE NEXT **GENERATIONS**



www.kuldiga.lv

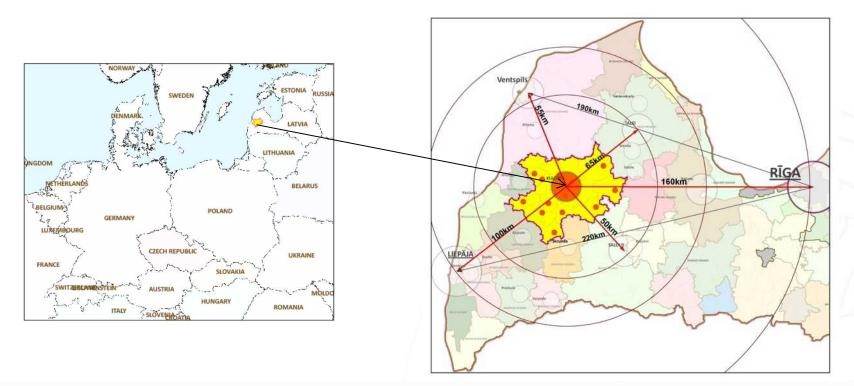


💓 twitter.com/kuldigasnovads

www.draugiem.lv/kuldigasnovads







Kuldiga is a historical town in the western part of Latvia, historical territory of Courland, with population of 11 200 (total population of Kuldiga Municipality including rural territories, 23 900)

(total population of Kuldiga Municipality including rural territories- 23 900)



OLD TOWN



The historical centre of Kuldiga had started developing already in the 13th century and it has preserved the planning elements from the 13th –19th century

www.kuldiga.lv




💓 twitter.com/kuldigasnovads

www.draugiem.lv/kuldigasnovads





VENTA VALLEY



The river Venta forms up to 58 m deep valley in the vicinity of Kuldiga

www.kuldiga.lv



twitter.com/kuldigasnovads

🧶 www.draugiem.lv/kuldigasnovads







Waterfall is a significant geologic-geomorphologic object in the valley of the river Venta. The height of it varies from 1, 8 m to 2, 2 m. The width of the fall reaches 249 m.

www.kuldiga.lv



ytwitter.com/kuldigasnovads

www.draugiem.lv/kuldigasnovads





ANCIENT BRIDGE



Built in 1874 it is one of the longest brick bridges in Europe, constructed according to the standards of the 19th century

www.kuldiga.lv



💓 twitter.com/kuldigasnovads







ROOF LANDSCAPE



The buildings have tile roofs sometimes with downcast endings

www.kuldiga.lv



💓 twitter.com/kuldigasnovads

www.draugiem.lv/kuldigasnovads



THE PROJECT

The presented project is the case how Kuldīga Town promotes and maintains synthesis of Cultural Heritage and Nature Values for future by a set of several complimentary activities implemented starting from 2004.

www.kuldiga.lv



W twitter.com/kuldigasnovads





Foster planning, protection and good management of Kuldīga town landscapes to promote safeguarding of cultural heritage and nature values for the next generations

to improve ecological conditions and natural landscape of the river

- to restore and highlight Kuldīga town's culture and nature landscape on the banks of the river Venta
- □ to raise public awareness and promote the image of Kuldīga town within the Venta valley as an important heritage site





💓 twitter.com/kuldigasnovads



ECOLOGICAL EFFECTS

Improved water quality

□ the precondition to reduce pollution loads to the river is developed by implementing project for the new sewerage collection system

□ Project Live Venta-the overgrowth with water plants is limited and ecological conditions of the river are significantly improved

Cleaned spawning sites thus promoting growth of fish population

□ the lamprey and salmon spawning sites as well as general fish resting sites before crossing the waterfall are maintained thus improving also spawning success in upper stretches of the river





💓 twitter.com/kuldigasnovads








www.kuldiga.lv



twitter.com/kuldigasnovads



VISUAL AND CULTURE HISTORICAL EFFECTS

Improved visibility of the river valley and waterfall landscape

the landscape value of the widest waterfall (249m) in Europe is enlarged by limitation of overgrowth with water plants in the river Venta

cleaned river banks, developed trails and arranged view perspectives

Renewed and highlighted culture historical landmarks

renovated trademark of the town – the old brick bridge over the river Venta

□ renovated town garden – historical venue of public activities

restoration of the pearl of wooden architecture – Kuldīga district museum

a concept for renovation of the streets in the old town of Kuldīga has been elaborated and subsequent implementation of several street reconstruction projects has been finished

www.kuldiga.lv



😏 twitter.com/kuldigasnovads

www.draugiem.lv/kuldigasnovads



/ww.facebook.com/kuldiga.tourism

Kuldīgas novada pašvaldība, Baznīcas iela 1, Kuldīga, Kuldīgas novads, LV-3301, tālrunis 63322469, fakss 63341422, e-pasts: dome@kuldīga.lv





www.kuldiga.lv



🔰 twitter.com/kuldigasnovads

www.draugiem.lv/kuldigasnovads





Well developed infrastructure for recreation and nature education activities

Let the river Venta territory development (Mārtiņsala);

□ the Blue Fag Beach on the river Venta;

reconstructed town garden with an open-air cinema has become an important recreation territory for the inhabitants

Improved living conditions

□ both sides of the town separated by the river are connected to the centralized sewerage system

reconstruction of the old brick vault bridge and connected streets and squares



tter.com/kuldigasnovads

www.kuldiga.lv



www.facebook.com/kuldiga.tourism

uldīgas novada pašvaldība, Baznīcas iela 1, Kuldīga, Kuldīgas novads, LV-3301, tālrunis 63322469, fakss 63341422, e-pasts: dome@kuldīga.



Kuldīgas novada pašvaldība SOCIAL, EDUCATIONAL AND ECONOMIC **EFFECTS**



www.kuldiga.lv



ytwitter.com/kuldigasnovads

www.draugiem.lv/kuldigasnovads



PUBLIC PARTICIPATION

Activated and educated inhabitants

- □ River cleanup activities
- □ Training of teachers[¶] river as a resource for environmental education
- □ Artistic events
- □ UNESCO city game, conferences etc.

Developed new entertainment events for the citizens

- □ Open-air cinema
- "Flying Fish in Kuldīga"

Economic value

- Increased number of tourists
- □ Well arranged infrastructure for development of entrepreneurship

www.kuldiga.lv



tter.com/kuldigasnovads

www.draugiem.lv/kuldigasnovads



www.facebook.com/kuldiga.tourism

Kuldīgas novada pašvaldība, Baznīcas iela 1, Kuldīga, Kuldīgas novads, LV-3301, tālrunis 63322469, fakss 63341422, e-pasts: dome@kuldīga N





www.kuldiga.lv



💓 twitter.com/kuldigasnovads

www.draugiem.lv/kuldigasnovads



https://www.youtube.com/watch?v=qlIoOLw21HI

www.kuldiga.lv



😏 twitter.com/kuldigasnovads

www.draugiem.lv/kuldigasnovads



Thank you for your attention!

Kaspars Rasa

Director of the Kuldīga **Development agency** +371 63322235 +371 27840580 kaspars@kuldiga.lv



www.kuldiga.lv



💓 twitter.com/kuldigasnovads

