MANUAL FOR LANDSCAPE PLANNING Ministry of Sustainable Development and Tourism



Ministarstvo održivog razvoja LAMP (Projekat zemljišne administracije

Ministarstvo održivog razvoja LAMP (Projekai zemijišne administracije

o načinu izrade plana predjela

Priručnik o načinu izrade plana predjela

SANJA LJESKOVIC MITROV **MONTENEGRO**

Priručnik



Priručnik

o načinu izrade plana predjela

Ministarstvo održivog LAMP (Projokat zemijišne administracije i upravljanja), The World Gord Ministarstvo održivog razvoja i turizma Crne Gore

> Ministry of Sustainable Development and Tourism

MANUAL FOR LANDSCAPE PLANNINIG

□ INTRODUCTION

- defining terminology in landscape planning in Montenegro, European Landscape Convention, legal basis / levels, schemes, purpose and which is intended
- IMPLEMENTATION OF LANDSCAPE PLAN
- Jandscape analysis (methodology, implementation)
- Jandscape plan
- detailed study landscape
- □ PARTICIPATION
- ANNEX visual impact assessment, field form

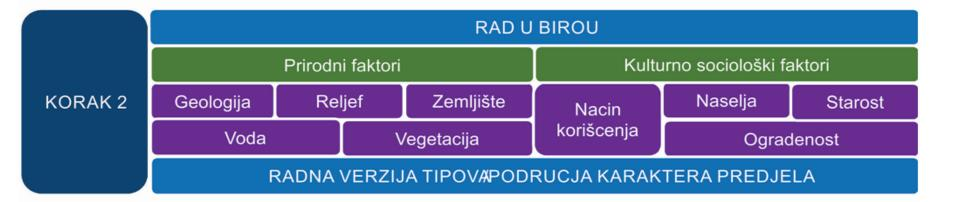
TERMINOLOGY

- LANDSCAPE
- LANDSCAPE POLICY
- ENVIROMENTAL PROTECTION
- LANDSCAPE MANAGAMENT
- LANDSCAPE PLANNING
- CULTURAL LANDSCAPE
- NATURAL LANDSCAPE

- LANDSCAPE TYPES
- LANDSCAPE CHARACTER AREAS
- LANDSCAPE ELEMENTS/
 LANDSCAPE PATTERNS
- LANDSCAPECHARACTERASSESMENT
- LANDSCAPE EVALUATION
- LANDSAPEVURNABILITY

METODOLOGY OF LANDSCAPE CHARACTER ASSESMENT

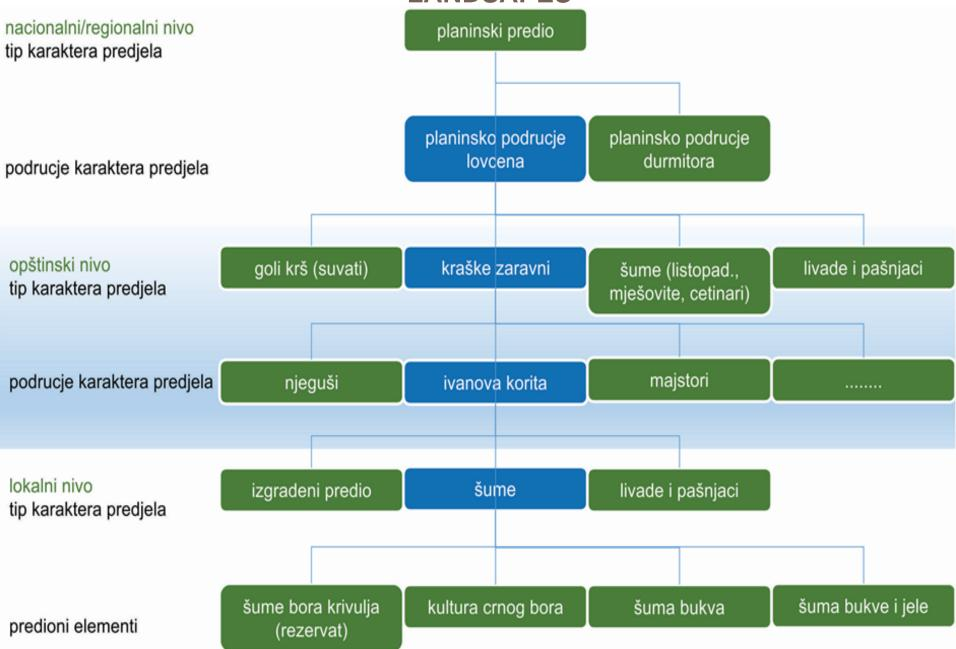
KORAK1	DEFINISANJE OBIMA		
	Svrha i ciljevi	Razmjera i niivo detaljnosti	
	Potrebni podaci i radni tim	Obim ucešca zainteresovanih strana	



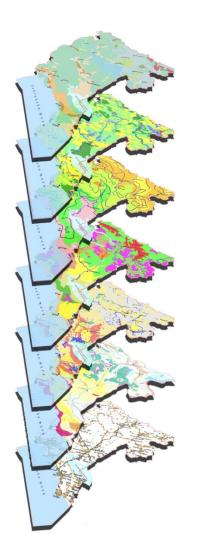
KORAK3	TERENSKI RAD		
	Predioni elementi	Estetski i vizuelni faktori	Stanje, osjetljivost, trendovi

	KLASIFIKACIJA I OPIS		
KORAK4	Karta tipova/podrucja	Opis tipova/podrucja	Identifikacija kljucnih
	kakarktera	karaktera	karaktera

LEVELS OF IDENTIFICATION AND CHARACTERIZATION OF LANDSAPES



INFORMATION BASE - OVERLAPPING OF MAPS

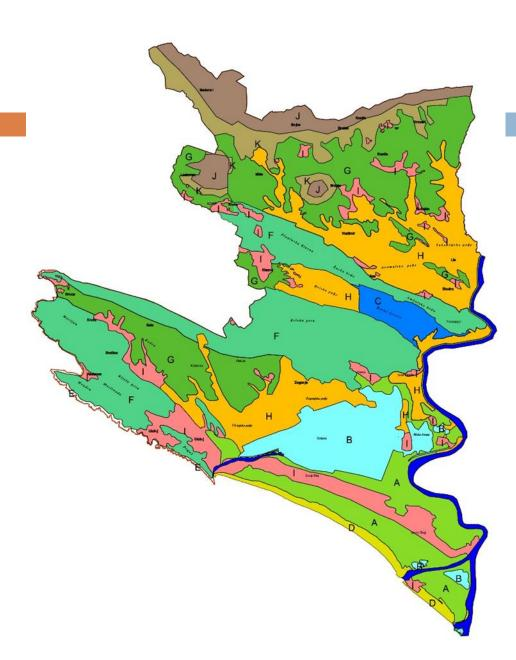


- Analysis of maps, relevant information and satellite imagery for understanding the landscape from and perception of how the various factors that shape the area appear together and formed the interaction patterns of landscape character
- research in office in field of: geology, terrain, land cover and distribution of settlements
- Overlapping maps should indicate a clear correlation between the different factors and allow the identification of areas with a similar character

Protection of natural and cultural landscapes and landscape planning

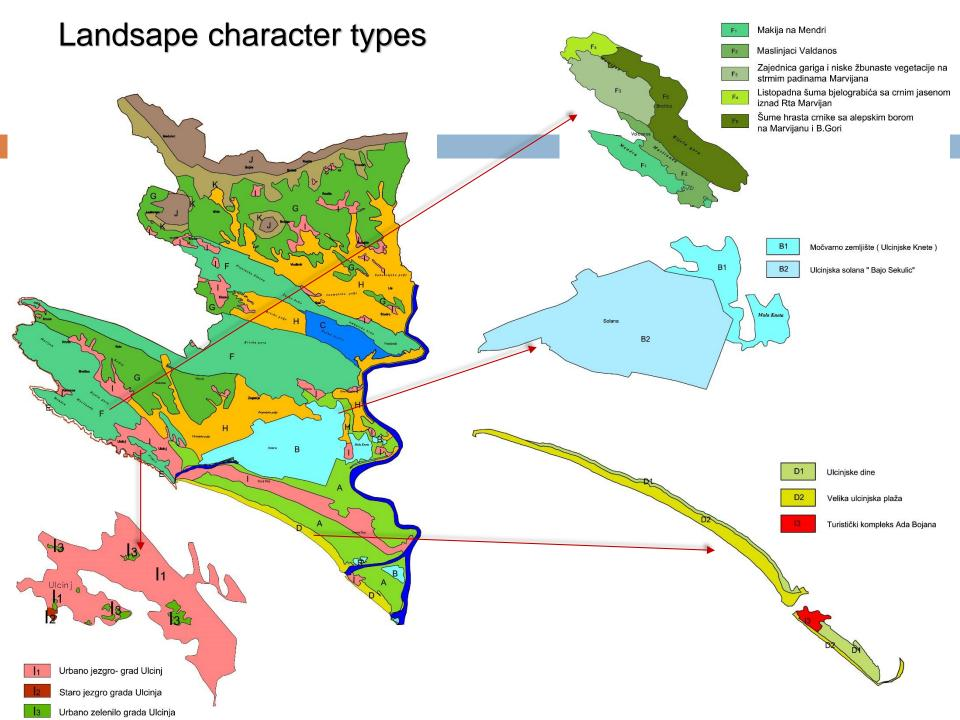
Landscape plan may propose protection of natural areas which are recognized as valuable. Can propose boundaries of such sites, provide descriptions of areas and key features relevant to the protection of certain areas.

Landscape plan can initiate protection of a cultural landscape on the basis of its authenticity, integrity, level of conservation, uniqueness and rarity, historical, scientific, architectural or other social significance. Can also provide guidance and measurements for the protection of "buffer" zones.



Landscape types– exemple Municipity of Ulcinj

A	Šume priobalnog i plavnog pojasa na aluvijalnim terenima
В	Močvarno zemljište na aluvijalnim terenima
C	Jezero sa barskim sedimentima
D	Šljunkovito-pjeskovita obala
E	Primorski grebeni i stjenovite obale
F	Brdsko zaleđe na slojevitim krečnjačkim terenima
G	Brdovito i planinsko zaleđe na flišu (pločasti pješčari)
н	Polja sa ekstenzivnom poljoprivredom na aluvijalnim terenima
1	Izgrađena područja- naselja
J	Planinsko zaleđe na masivnim krečnjacima
к	Pretežno šumovite padine na deluvijumu





THANK YOU FOR YOUR ATTENTION