

### REPUBLIC OF ARMENIA Ministry of Urban Development



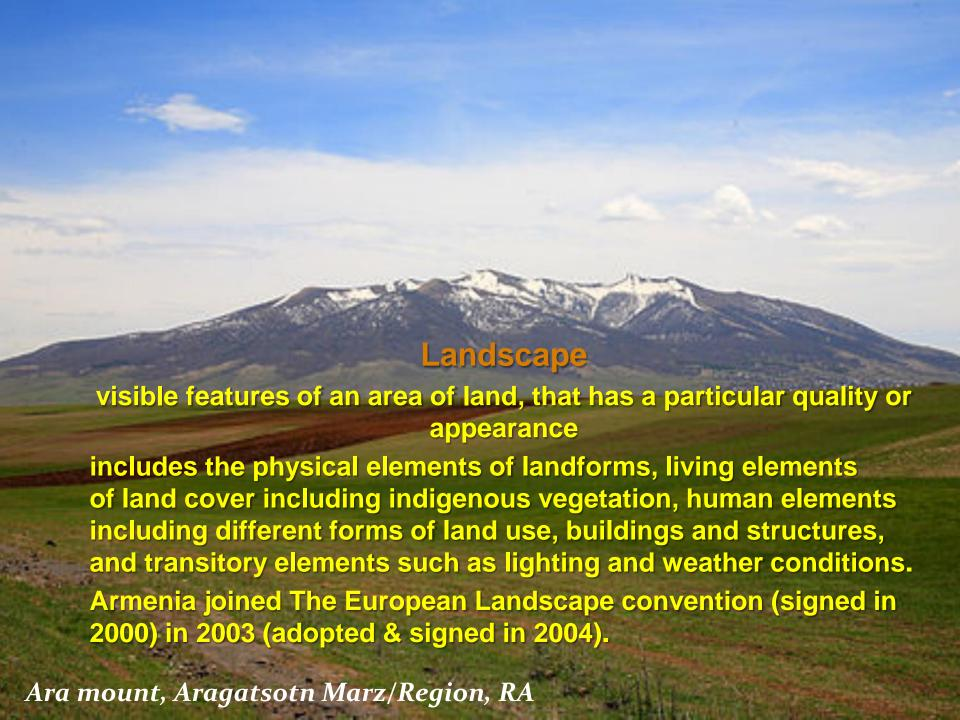
## 8-th council of Europe conference on the European Landscape convention

Department of Foreign Relations
Arman Haroutyunyan

March, 2015 Strasbourg, France

The Age Track I divide the late.

Khor Virap Monastery (Ararat Marz/Region, RA)



As the landscape expresses the human qualities of the territory, we need to qualify and identify its features to supervise the safe changes to provide:

- healthy and sustainable environment creation, aiming the wellbeing of citizens and rising the attractiveness of the communities,
- · public participation and awareness rising,
- public activities, job generation.

Thus, as the Convention concentrate its attention to the territories as integrity of all types of landscapes, Landscape Convention process in RA refers all kind of areas, such as:

- natural,
- urban,
- rural,
- suburban.







Highland Lake Sevan, 1900 m (Gegharqunik Marz/Region, RA)



### Implementation reports:

Natural resource use principles are regulated by,

<< The Land Code>>,, << the Water Code >>, << The Forest Code >> and other legislation.

<u>Urban sector is regulated,</u>

<< The Urban Law>>

Within Armenia's obligations under the European Landscape Convention in 2011, the following measures are implemented.

The government's decision N 308-N adopting the 2011-2014 list of events of obligations implementation of RA arising from the "European Landscape Convention".

- The Ministry of Urban Development has developed a "landscape of Armenia's national policy fundamentals."
- Armenia's Civil Service Council approved by N 952-A decision the amended plan by the civil servants for inclusion of landscape convention issues in of the new civil servants training.
- Under the supervision of the Ministry of Urban Development a "Sevan lake ocentral and direct impact zones, recreational, landscape, territorial organization and urban development project has been developed, including urban and landscape standards". This document was prepared by the requirements of the Convention.
- "Landscape Management" section of the processing instruction. "
- methodological manual for "Spatial planning documents has been published.
- The Ministry of Culture has been developed by the Kiev regional initiative "Cultural heritage restoration of historic cities" pilot program "Goris tourism development" and "Khosrov" State Reserve historical cultural monuments restoration and use Program "governmental decisions.
   The correction of Yerevan City Master Plan is being implemented by the Municipality as well as
  - Hrazdan Gorge resort rehabilitation program, Victory Park reconstruction development and investment project -Y.Koghbatsi streets of Northern Avenue reconstruction project development and implementation.

### Education and training

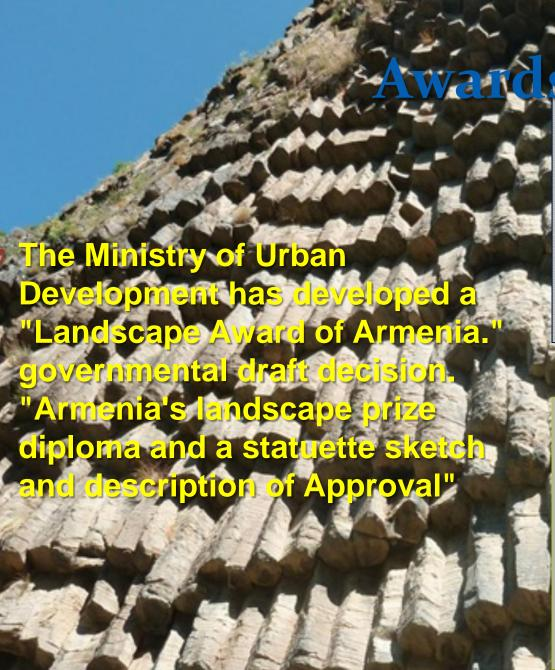
- Within the frame of Council of Europe Conference of Ministers responsible for Spatial Planning (CEMAT) in 2003-2008a series of conferences devoted to the problems of spatial planning and landscape have been organized.
- Exhibition of children works
- "The landscape through the eyes of children held in the Museum of Architecture."
   Children National Gallery. Children's activities are also shown Strasburg European Palace.
- The Ministry of Education and Science has developed the "Geography" profession of state educational standards project, which is currently in compliance with the education qualifications. "Geography" profession basic training courses for "Landscape study" made by the specialists within the profession. landscape assessment and operations for the «Forestry and Landscape Gardening" state educational standard of the profession and professional courses are also included in the "Landscape Design" course.
- In secondary schools, "Geography" the 12th grade course "natural economy of developing countries, regions and features," "Dry (ARID) agrarian regions" and "global environmental problem" themes are included the curricula materials.
- Yerevan State University, Department of geology and geography undergraduate and graduate courses within the framework of the implementation of the European Landscape Convention study "landscape study", "landscape planning", "Landscape Ecology" disciplines.
- The university specialists carry out scientific work in landscape planning. The work is actually in the Syunik, Aragatsotn and Lori "Landscape Framework Plan" formation stage.


Natural tunnel on Goris-Kapan highway, (Syunik Marz/Region, RA)




A series of workshops on "The implementation of the European Landscape Convention " have been organized in The provinces in 2013.









# Landscape planning (culture)

RA consider 3 level approaches to landscape planning forms (landscape activities-governence, planning, protection) mutually connected with Urban planning levels:

	Spatial planning level	Landscape planning form	Inclusion	Scale
	External level-The spatial development plans Settling plan Territorial plan	Landscape concepts, programs	The whole country	1:200000 1:100000 1:50000
28	1-st level Urban united environment • Mater plan	Landscape master plan	Settlement	1:10000 1:5000
38	2-nd level Municipal unit- district environment • Zonning plans	Landscape plan	Part of a settlement	1:2000 1:1000 1:500
	3-rd level Human environment Development, maintenance plan	Green plan	Part of a district	1:200 1:50 1:10

# Implementation of new projects

Development of the projects of simplified plans of 20 rural communities adjacent to "Sevan" National Park are coordinated. The most important tasks are definition and detachment of areas favorable for recreation development in "Sevan" national park 500 meters from the border zone of as well as development trends and management of the areas of natural and urban landscapes of those communities and overall performance improvement.

Spatial planning documents are processed by the Ministry, coordinating activities within the province of Syunik "Tatev" Monastery protection zone development scheme documents and Jermuk city's general plan change projects.

"Tatev" Monastery protection zone development scheme draft documents relating to the solutions applied in the area of cultural preservation and environmental constraints to ensure the environmental integrity and preservation of the natural contours of the landscape design solutions have been selected by the supremacy of the principles.

A number of general plans and zoning plans for RA settlements in complience with Landscape convention principles (a chapter dedicated to different aspects of landscape multifactor analysis-natural, antropogenic, aesthetic etc., and ways of perspective maintenance and improvement, measurements for protection) is being elaborated under the supervision of the Ministry of Urban Development.

Jermuk resort bridge (Vayots Dzor Marz/Region, RA)



Order to integrate the antropogenic factors into natural landcape in the most harmonic and safe manner, besides the new projects corrections in formated urban areas also are needed. This include also:

- Estimate identified landscape` in consideration of given values by stakeholders and the public;
- Develop public, local and regional authorities and other interested parties to participate in the mechanism of processing and implementation of the landscape.



We have to improve the quality of our environment (landscapes), making our settlements attractive for people.

#### Need to specify:

- where and how to live
- □ where we want to live, where to go to work or school, how to get there (healthy places for living and activities)
- emergence of streets, public places

## A list of driving forces for landscape changes

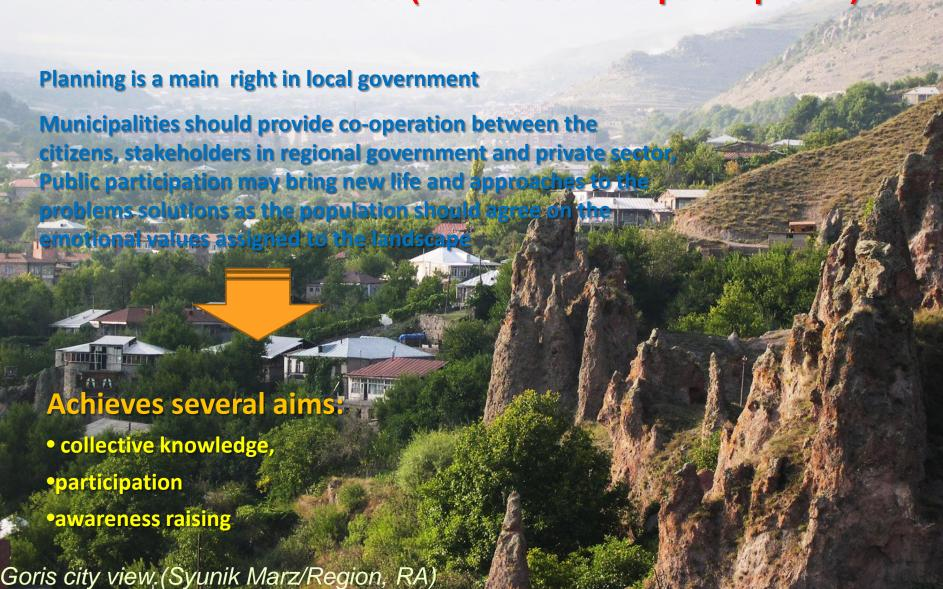
- Housing demands
- Trade and industry
- Tourism
- Agriculture, forestry
- Fishing
- Mining
- Transport
- Energy

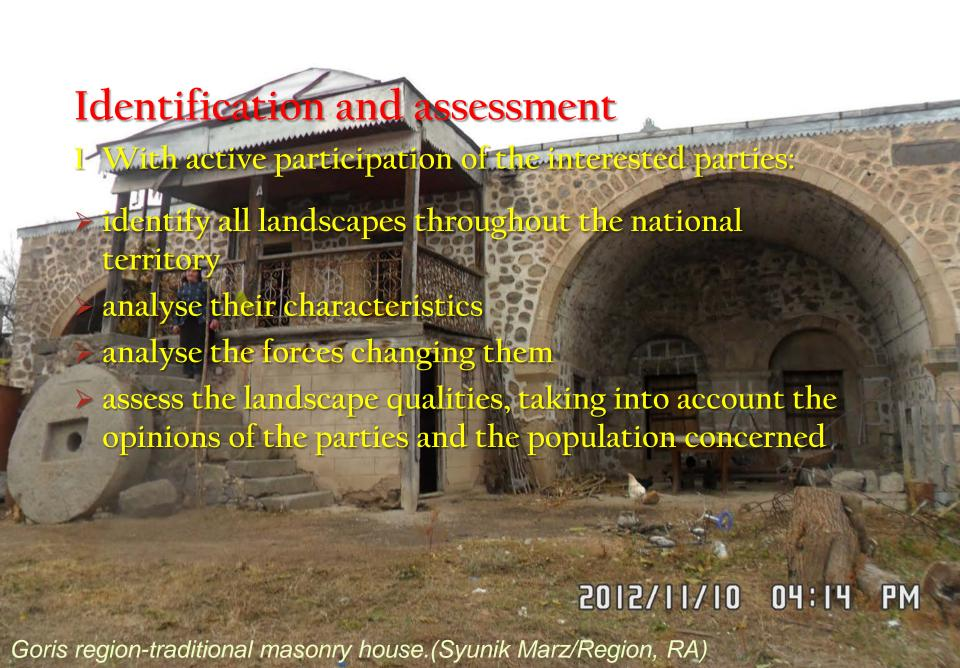
#### **Natural hazards**

- Wind
- Heavy rain
- Flooding
- Land and snow

Zorats qarer-Stonehenge 7500 B.C.(Syunik Marz/Region, RA)

## Government policies Private sector activities (awareness and participation)





# Here are the key fields for smartening Goris city

Smart Governance
Smart Economy
Smart Mobility
Smart Environment
Smart People
Smart Living

improvement of better quality of microclimatic conditions and ecological situation in the city. Existence of Vararakn river and its valley landscape can serve as a driver for involving into the ecological framework for revitalization of river landscapes and supporting mild microclimatic conditions provision. Moreover, the historical village nearby with the ancient grottos (cave) settlements-shelters increase the attractiveness of the city for the visitors.

- Innovation management in traditional businesses
- usage of renewable energy,
- new technologies,
- construction of smart green houses

oriented towards sustainability of city structure

Main view to Goris historical cave settlement. (Syunik Marz/Region, RA)



