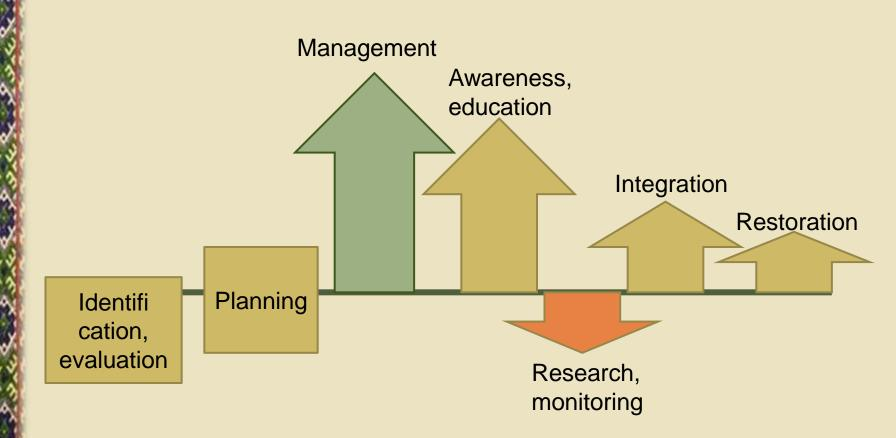
## Implementation of the European Landscape Convention in Lithuania 2011-2012

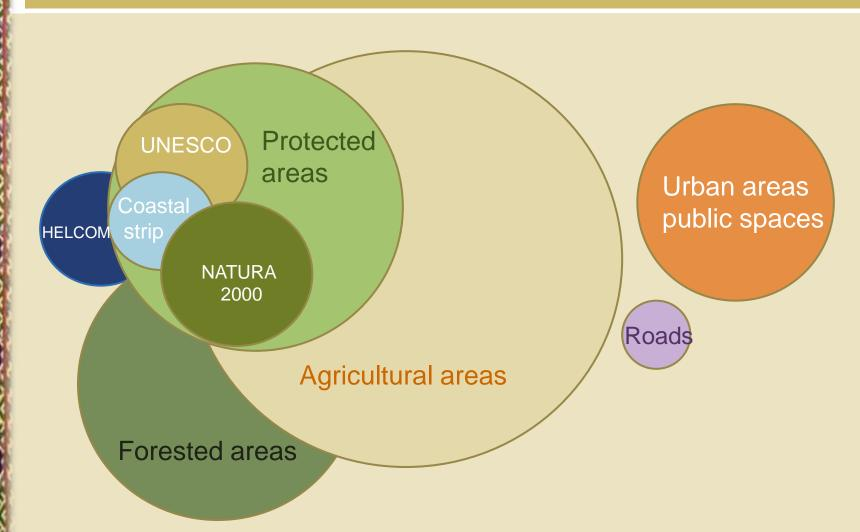
Dr. Giedrė Godienė,

Chief Desk officer of the Landscape Division, Department of Protected areas and landscape, Ministry of Environment

## The efforts 2011-2012



## Areas and instruments



# Planning

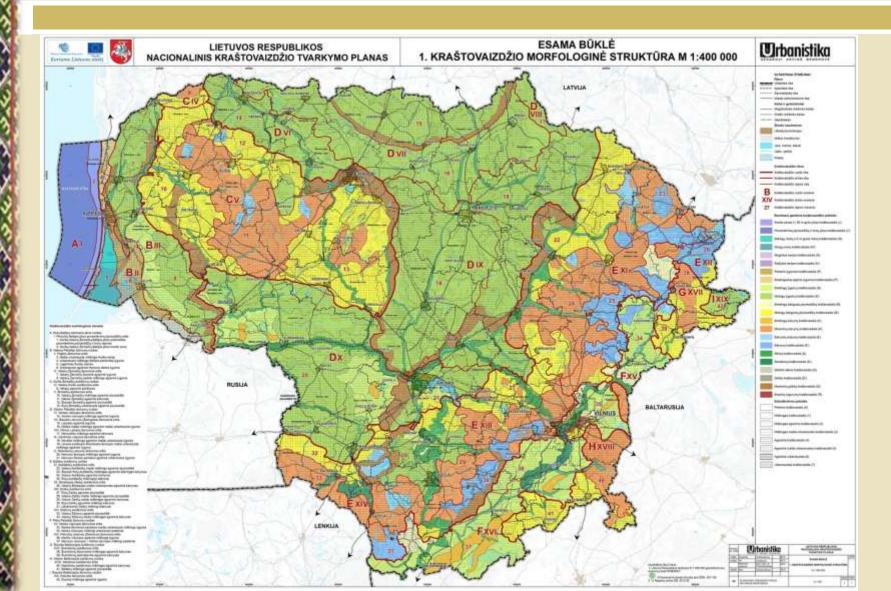
#### Coastal strip:

- Landscape management plan of the continent part of the Coastal Strip (2011)
- The Plan of adjustment of the borders of the Coastal Strip (2013)
- The recreational Plan of the Coastal Strip (2013)
- Management plan of the Curonian Spit national park (UNESCO) (2012)
- General Plan of the Neringa municipality (2012)
- Protected areas, NATURA 2000 borders and management planning
  - National landscape management plan (2014)
- Landscape plans of the several districts (regions) (2013)
- Special Lithuania-Poland Cross-border plan (2013)

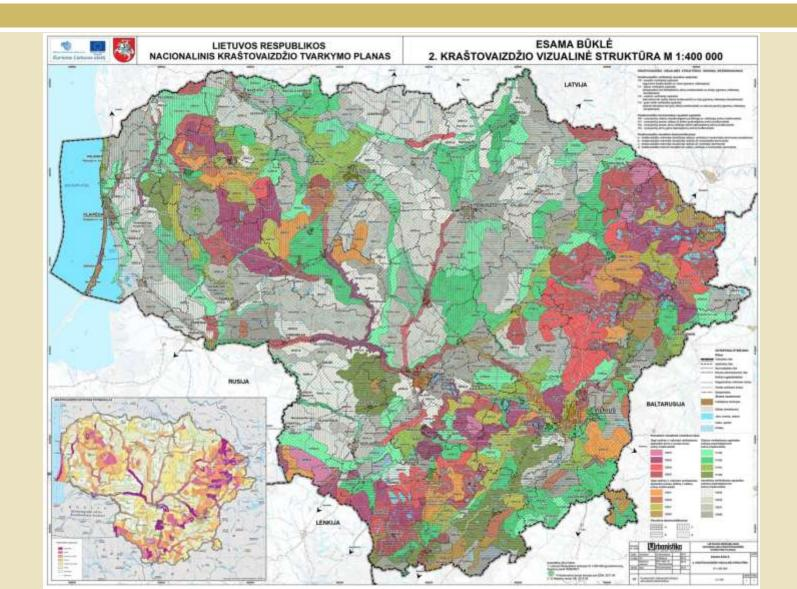
## Coastal strip management plan (2011)



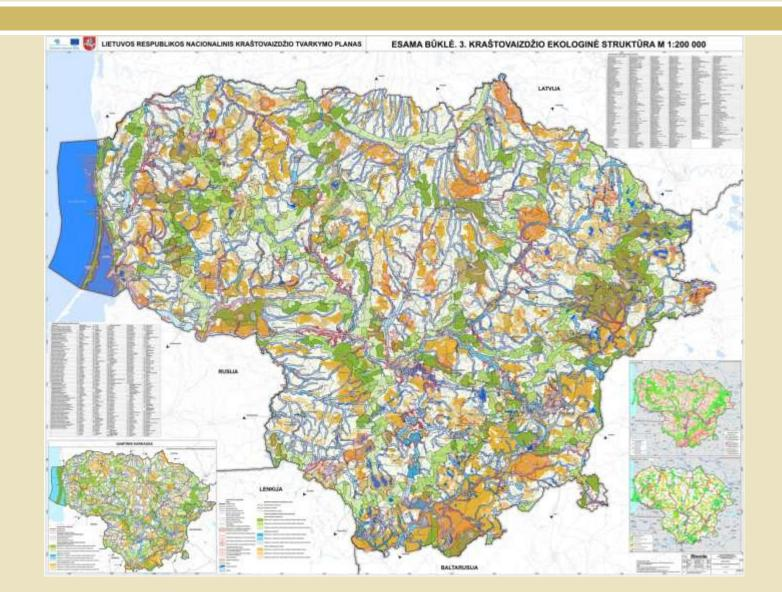
### National landscape management plan. The present situation. Physical morphology.



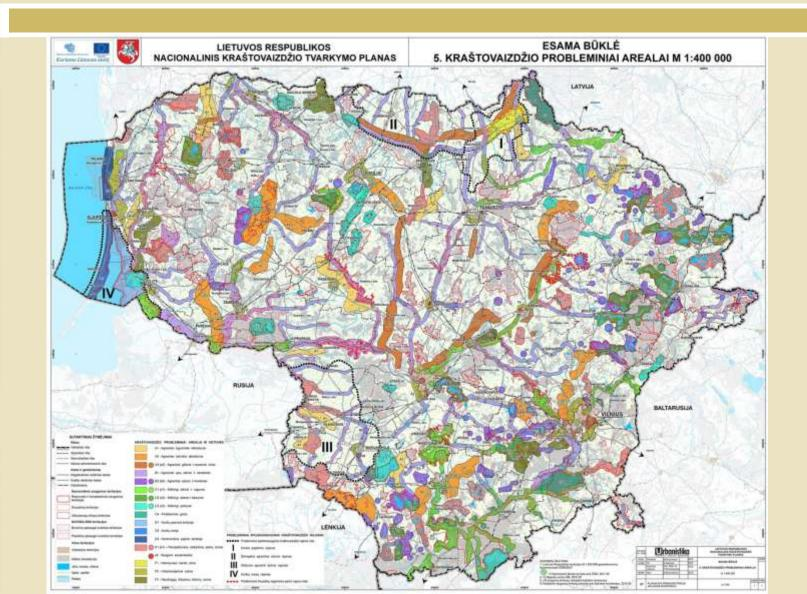
## National landscape management plan. The present situation.Visual structure.



### National landscape management plan. The present situation. Ecological structure.



### National landscape management plan. The present situation. Problemic areals.



# Methodologies

- The recommendations on the pursue of the Visitors Monitoring (for National and Regional parks) (2012)
- The recommendations on the pursue of the Visual Landscape Monitoring (for National and Regional parks) (2012)
- The recomendations on the Solar power plants installation (2012)
- The recommendations on the design of information system for the Coastal strip continent part (2013)
- Urban vegetation management Guide (2013)
- Green spaces planning and design Guide (2013)
- Landscape Guidelines for the roads and railways (2014)
- Guide for the installation of commercial advertising near the roads (2014)

# Transboundary cooperation



Curonian Spit jointly nominated by Lithuania and the Russian Federation, was inscribed on the World Heritage List (994) in November 30, 2000

In accordance to the World Heritage Committee Decision 35COM 7B.99 the Lithuanian and the Russian States Parties:

2011 elaborated joint Draft statement of the OUV

2012 submitted a report of the State of conservation and joint Draft statement of the OUV for WHC

2013 elaborated joint Draft of the common Management plan of the Curonian Spit

# International projects







Implementing European Landscape Convention in the South Baltic region 2010-2013 Poland, Denmark, Sweeden



**Development of a Pilot Ecological** Network through Nature Frame areas in South Lithuania 2010-2014







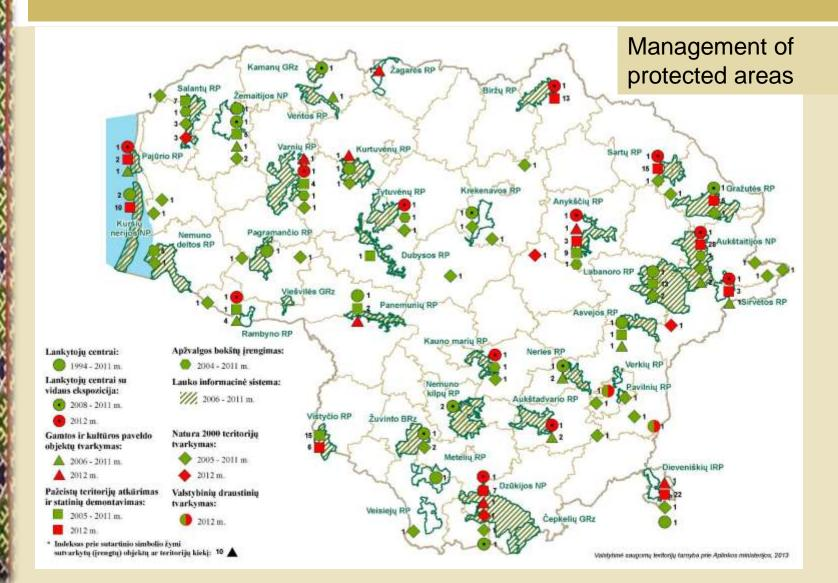






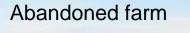


## Management




## Management

Rehabilitation of Protected areas












## Management







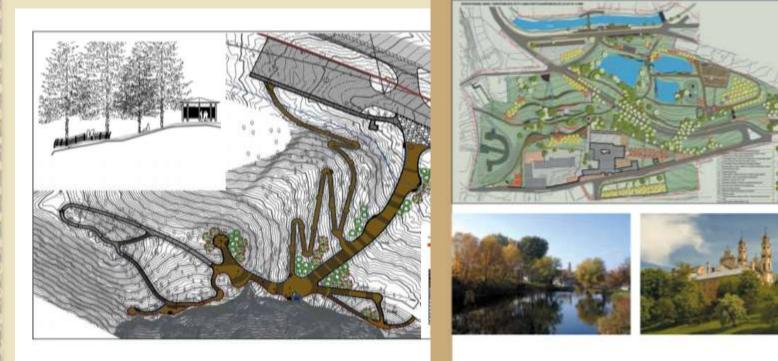
Protected areas






# National contest of the works of Landscape architecture 2011:

27 projects of 36 authors



#### Publications of 2012-2013



•The compendium of ELC related texts (2012)

•The starting issues set of periodical magazine "Lithuanian landscape diversity"



II. The projects of Landscape planning and design

A REAL PROPERTY AND A REAL PROPERTY A REAL PROPERTY A REAL PROPERTY A REAL PROPERTY A

8.9

#### **Qualification raising**

• Trainings for 479 specialists of Protected areas in 2012



- Seminars for specialists of Municipalities in 2011
- •International conference on the Urban trees management, arboristic culture, 2011




11 new expositions in the Information centres of the National and Regional parks were installed in 2012




### The 20th anniversary of State parks establishment

- Information
- Conference at the Parliament
- Action of slow tourism



#### KVIEČIA LIETUVOS REGIONINIAI PARKAI



#### Posters on the 20th anniversary of State parks: "Discover and recognize"

#### ATRASK IR PAŽINK LIETUVOS SAUGOMAS TERITORIJAS


#### ATRASK IR PAŽINK LIETUVOS SAUGOMAS TERITORIJAS



ATRASK IR PAŽINK

LIETUVOS SAUGOMAS TERITORIJAS





Nature schools, green lessons, children contests







### National session of the Lithuanian Landscape Award, 2012

#### 27 candidates:

14 municipalities, 4 directions of the protected areas,3 public institutions, 2 local communities, 2 enterprices;2 persons, 1 school.

Juri: Ministriy of Culture Ministriy of Agriculture Commision on the care of Ethnic culture, Parliament of LR Departament of the Cultural heritage under the Ministry of Culture State Service on Protected areas Association of the Landscape architects of Lithuania Association of the municipalities of Lithuania

#### National session of the Lithuanian Landscape Award. Conference 2012-10-19





#### National session of the Lithuanian Landscape Award. Exibition

2012 M. GERIALSIU KRAŠTOVAJZDŽKO TVARKYMO DARSU PARODA

VIESOJI ISTAIGA "EUROPOS PARKAS" Muziejus po atviru dangumi Neries upės slėnyje

2012 M. GERIALSHU KRAŠTOVAJZDŽIO TVARKYMO DARBU PARODA

UTENOS RAJONO SAVIVALDYBÉ Utenos miesto parkai

















2012 M. GERIALISIU KRAŠTOVAIZDŽIO TVARKYMO DARBŲ PARODA SARUNO KIAUNES PROJEKTAVIMO STUDIJA Zarasų miesto apžvalgos ratas ir skveras Bukonto g., priešais biblioteką









2012 M. GERIAUSIU KRAŠTOVAIZDŽIO TVARKYMO DARBU PARODA

GARGŽDU MIESTO BENDRUOMENĖ Gargzdu parko galimyblu studija













27


#### National session of the Lithuanian Landscape Award 2012




Lithuanian Landscape Award 2012: Utena district municipality: U-parks. U-turn we love.



#### The Competition "Time changes the World"





Pupils and adults.

Comparison of the photos of 2012-2013 with the 2002 and older. 2013-06: the exibition and the interactive map of changing Lithuanian landscape



## Thank You and welcome to Vilnius